1. RESTRICTED ENTRY OF AUTOMOBILE





Latitude

12.8878262 N

Local 01:05:12 PM GMT 07:35:12 AM

Longitude

74.8606912 E



Padua Bus Stop, Edapally - Panvel Hwy, Kadri Hills, Kadri, Mangalore, Karnataka 575016, India

Latitude 12.8878262 **N**

Local 01:04:26 PM GMT 07:34:26 AM Longitude 74.8606912 E



Padua Bus Stop, Edapally - Panvel Hwy, Kadri Hills, Kadri, Mangalore, Karnataka 575016, India

Latitude

12.8878262 N

Local 01:04:12 PM GMT 07:34:12 AM Longitude

74.8606912 E



Kadri, Mangalore, Karnataka 575016, India

Latitude 12.8878262 N

Local 01:08:07 PM GMT 07:38:07 AM Longitude 74.8606912 E

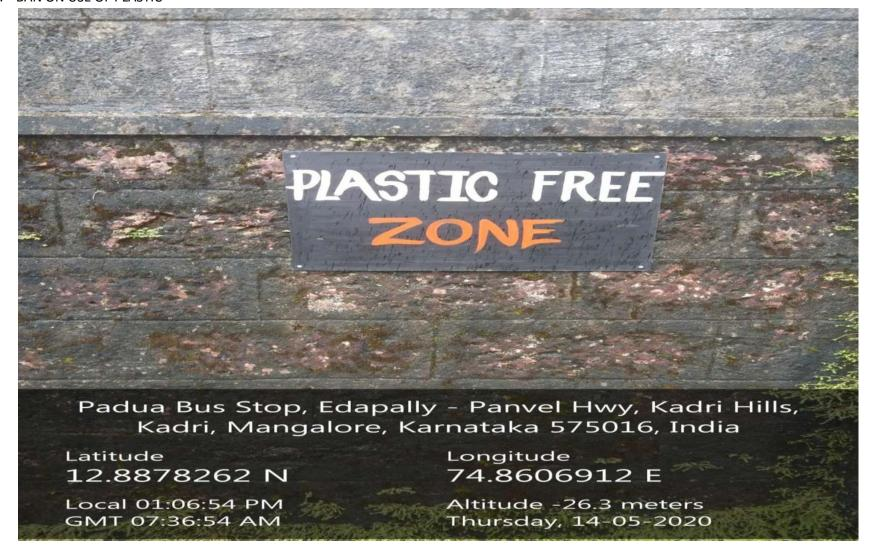


Padua Bus Stop, Edapally - Panvel Hwy, Kadri Hills, Kadri, Mangalore, Karnataka 575016, India


Latitude 12.8878262 N

Local 01:07:17 PM GMT 07:37:17 AM Longitude **74.8606912** E

2. BAN ON USE OF PLASTIC



3. LANDSCAPING WITH TREES AND PLANTS





1-5-209/9, Kadri Hills, Kadri, Mangalore, Karnataka 575003, India

Latitude 125327.15216 N

Local 11:35:44 AM GMT 06:05:44 AM Longitude 745131.50324 E

Altitude -18.267792 meters Tuesday, 28-07-2020

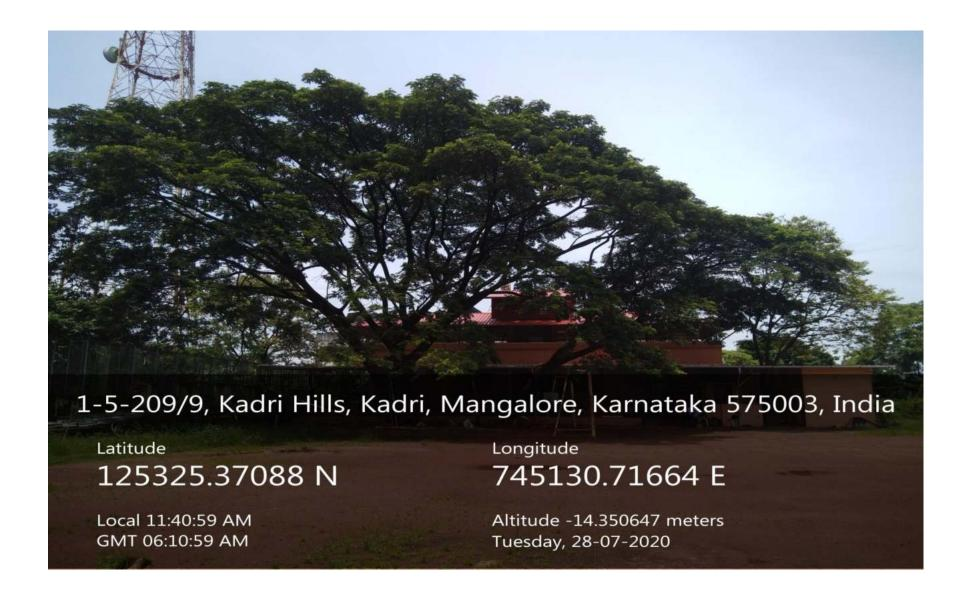


1-5-209/9, Kadri Hills, Kadri, Mangalore, Karnataka 575003, India

Latitude 125327.19176 N

Local 11:35:13 AM GMT 06:05:13 AM Longitude 745131.30308 E

Altitude -18.913849 meters Tuesday, 28-07-2020





1-5-209/9, Kadri Hills, Kadri, Mangalore, Karnataka 575003, India

Latitude 125326.2248 N

Local 11:38:44 AM GMT 06:08:44 AM Longitude 745132.2254 E

Altitude -31.555603 meters Tuesday, 28-07-2020

